AVALANCHE AWARENESS


A very brief introduction

(or review for some of you)

We like to play in the snow.

But around here we have to go to the mountains to find it.

And there are some steep and deep spots.

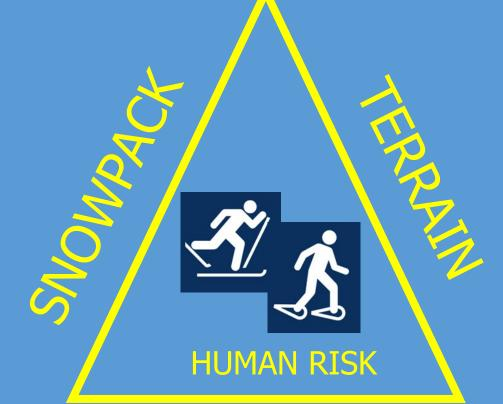


And sometimes all that deep on the steep fails.

That is a place you do NOT want to be.



THE AVALANCHE AWARENESS TRIANGLE



WEATHER

North American Public Avalanche Danger Scale

Avalanche danger is determined by the likelihood, size, and distribution of avalanches. Safe backcountry travel requires training and experience. You control your risk by choosing when, where, and how you travel.

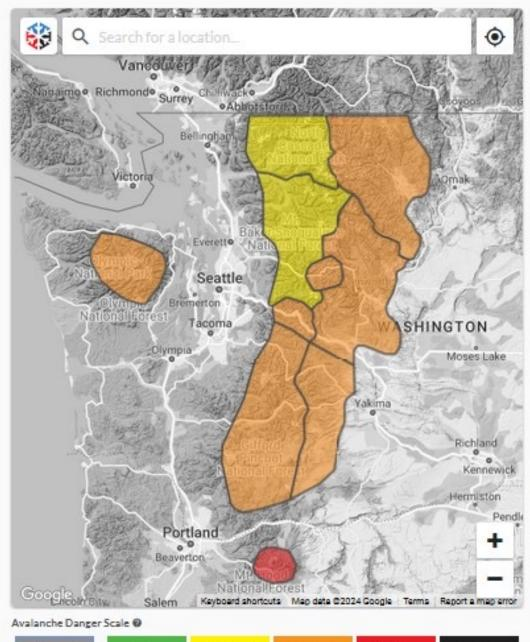
Danger Level	Travel Advice	Likelihood	Size and Distribution	
5 - Extreme	Extraordinarily dangerous avalanche conditions. Avoid all avalanche terrain.	Natural and human-triggered avalanches certain.	Very large avalanches in many areas.	
4 - High	Very dangerous avalanche conditions. Travel in avalanche terrain not recommended.	Natural avalanches likely; human-triggered avalanches very likely.	Large avalanches in many areas; or very large avalanches in specific areas.	
3 - Considerable	Dangerous avalanche conditions. Careful snowpack evaluation, cautious route-finding, and conservative decision-making essential.	Natural avalanches possible; human-triggered avalanches likely.	Small avalanches in many areas; or large avalanches in specific areas; or very large avalanches in isolated areas.	
2 - Moderate	Heightened avalanche conditions on specific terrain features. Evaluate snow and terrain carefully; identify features of concern.	Natural avalanches unlikely; human-triggered avalanches possible.	Small avalanches in specific areas; or large avalanches in isolated areas.	
1 - Low	Generally safe avalanche conditions. Watch for unstable snow on isolated terrain features.	Natural and human-triggered avalanches unlikely.	Small avalanches in isolated areas or extreme terrain.	





https://nwac.us/

Avalanche Forecast By Zone



				and the second se	
General	1-Low	2 - Mod	3 - Cons	4 - High	5 - Extr
lef-					

Get Involved

Become a Member

Become a Volunteer



Building a Foundation for

Winter Backcountry Travel



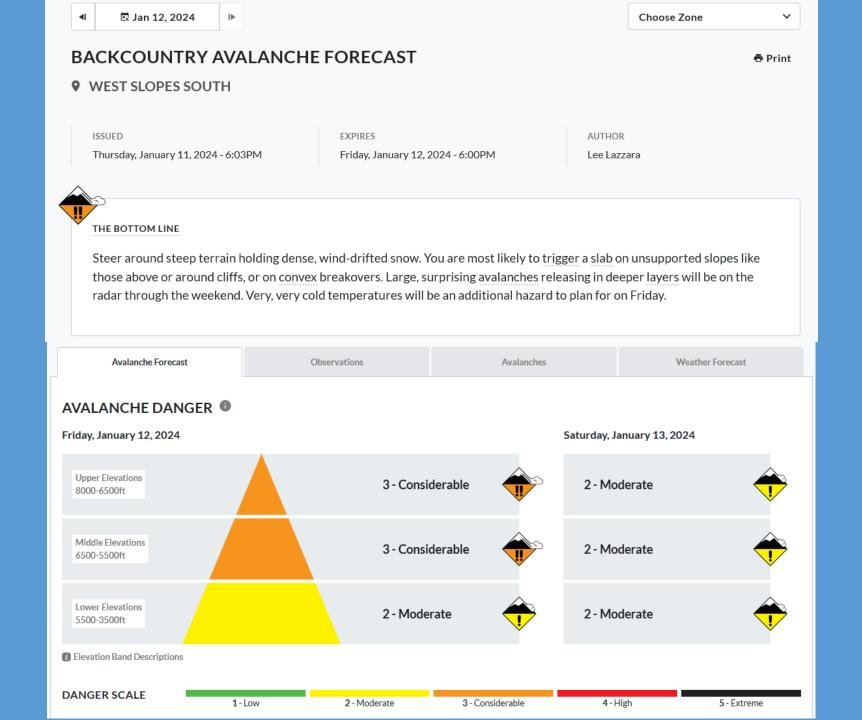
News

 Laying Tracks is back for January 2024! Register to continue your backcountry education <u>here</u>.

Meet Your Forecasters in Cle Elum and Portland this January! RSVP here.

Forecasting Operations

- <u>Avalanche Forecasts</u> issued daily at 6pm
- Mountain Weather Forecasts: Twice daily (7am, 2pm) starting 12/1
- New Avalanche Forecast Morning Updates (when necessary)
 - 7:30am for non-warning updates
- Support your local community by submitting an observation.
- · We built an app! You can download here: Apple or Android



NEW THIS YEAR!

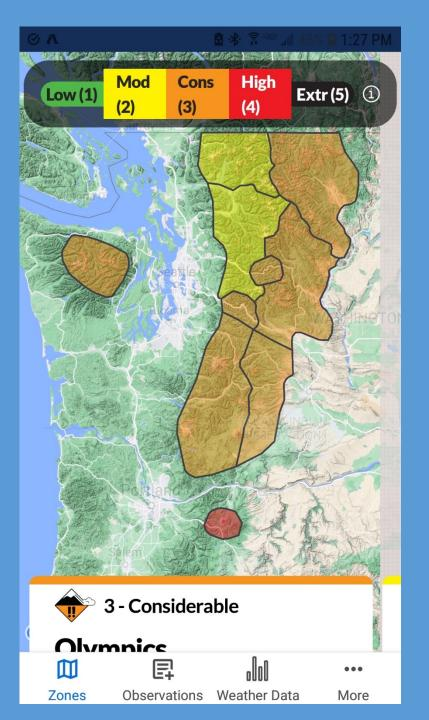
FORECASTS IN A PHONE APP for ANDROID AND IPHONE





It will look like this.

Drag the zones at the bottom to pick, then drag it up for details



SO BE AVALANCHE AWARE

AND BE SAFE OUT THERE