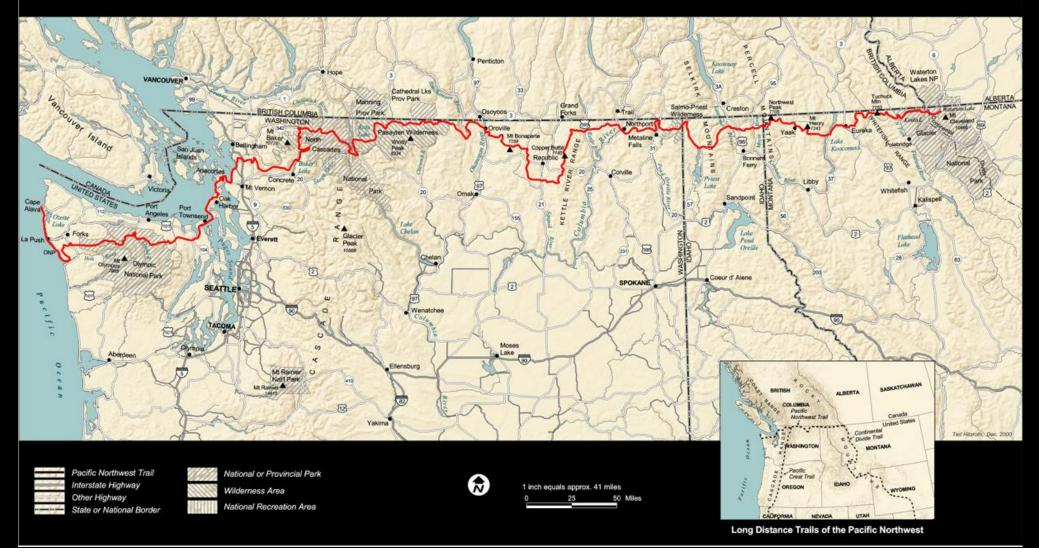

## Hiking the Pacific Northwest Trail

by Brian Lewis

## The Pacific Northwest Trail














































































































## The Pacific Northwest Trail




















































## THIS IS GRIZZLY BEAR HAB

Both grizzly and black bear inhabit this area. Please keep this in mind as you enjoy the outdoors. We need your help for management of both species for future generations. Some roads have been closed in this area to provide security for elk, bear & other animals. Hunters: know your bears!

Campers: keep a clean camp! -- Hikers: be alert on trails!






## Intermission

































































































































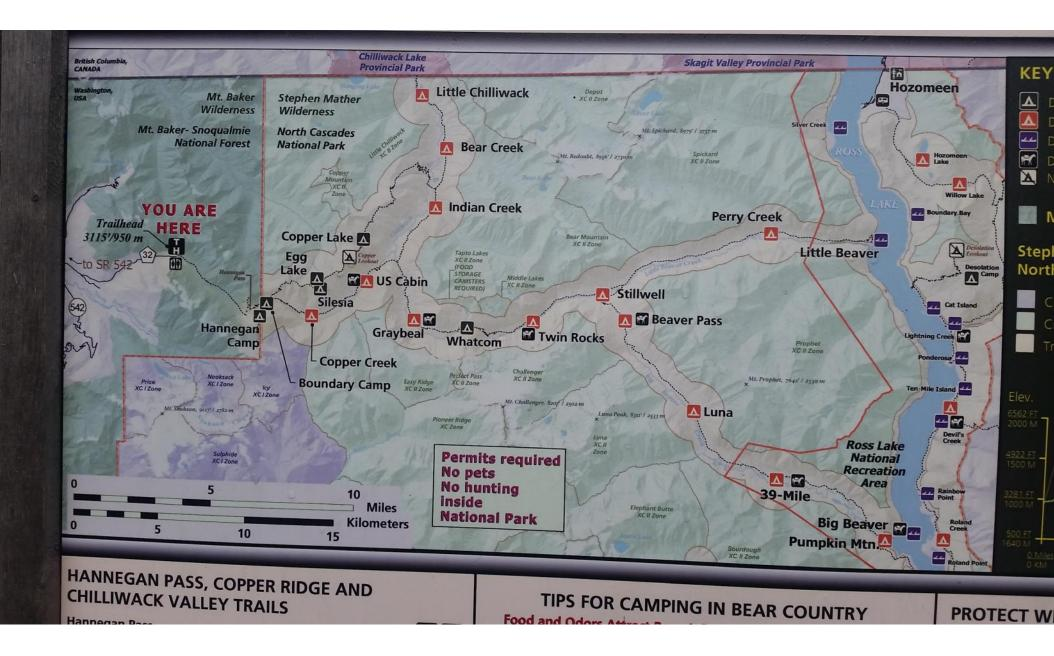


























## Logistics

- Primary source of info: <u>www.pnt.org</u>
  - Really quite complete
- Guidebook: Pacific Northwest Trail Digest by Tim Youngbluth
- Maps: print from <u>www.pnt.org</u>, optionally also use Guthook app
- Bottom line: <u>www.pnt.org</u> has just gotten better over time, pretty much everything you need is there now, or referenced from there

## "Best" Shorter Trips (very subjective!)

- In ONP: Ozette Triangle, Seven Lakes Basin/High Divide Loop, Grand Pass Loop. Or just all of the park E-W or W-E as you choose!
- Deception Pass Park on Whidby Island
- Mount Baker area: Oyster Dome, Park Butte Lookout, Baker Lake
- North Cascades: Devil's Dome loop (circumnavigate Jack Mt.)
- East Bank Trail to Desolation Peak (east bank of Ross Lake)
- Boundary Trail in the Pasayten Wilderness (80 miles one-way!)
- NE Way: 44 mile Kettle Crest Trail, 19 mile Salmo-Priest loop
- Idaho: Parker Ridge Traverse
- Montana: Whitefish Divide, and just *all* of the PNT in Glacier N.P.